
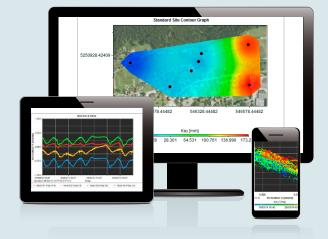
Leica GeoMoS Now! Customise, connect and stay in control



Leica GeoMoS Now! Review and share real-time monitoring data via a secure, customised website.

- Gain complete access to your monitoring data with any web-based device
- Inspect graphs, images, maps, tables and status reports, anytime, anywhere
- Make fast and informed decisions based on real-time data
- One simple, customised setup delivers automatic data analysis and distribution
- Specify user access and authorisation levels
- Store data securely, either locally or in the Cloud
- Seamlessly integrates with existing Leica GeoMoS projects





- when it has to be **right**



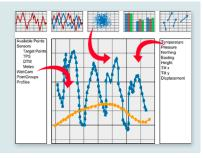


GeoMoS Now! - Always in control and a step ahead

Leica GeoMoS Now! Receive and react to real-time monitoring data with total confidence

Create your website

Leica GeoMoS Now! is a web-based application that provides total, round the clock access to monitoring project data via any web-based device. Data is instantly available and users don't require any previous knowledge of developing websites. Intuitive and easy-to-use configuration tools simplify the creation of webpages. Manage, analyse and distribute the key information after one simple setup. Using real-time data, early detection and fast reaction times can prevent potential problems before they develop, reducing risks and costs.



Flexible and secure user access

GeoMoS Now! gives you full control over security as access rights and authorisation levels can be set individually. Leica GeoMoS Now! simplifies information to suit both the needs of the user and the monitoring project. By visually editing monitoring data, different needs of various users such as engineers, experts, and managers can be met.



Visualisations in real-time

Receive accurate and timely overview on the status of projects by using a range of easy to interpret maps, graphs, images, tables, automatic reports and deformation scans. Enrich geodetic and geotechnical monitoring measurements with GIS shape files and raster data. GeoMoS Now! supports georeferenced industry data formats, so users can have customised views with additional dataset layers. Users can also add customised views to overlay datasets for interpretation.

Illustrations, descriptions and technical data are not binding. All rights reserved. Printed in Switzerland. Copyright Leica Geosystems AG, Heerbrugg, Switzerland, 2014. 823271en – 06.14. – galledia

Leica Geosystems AG Heerbrugg, Switzerland



www.leica-geosystems.com

- when it has to be **right**